

KEY MAP

U.S.G.S. QUADRANGLE MAP
METUCHEN, NJ - PANEL (2019)
SCALE: 1"=2,000'±

VICINITY MAP
SCALE: 1"=150'

UTILITIES LIST

PSE&G Co. Manager-Corporate Properties 80 Park Plaza, T6B Newark, NJ 07102

Cablevision of Raritan Valley 275 Centennial Avenue CN 6805 Piscataway, NJ 08855 Attn: Margurite Prenderville

Construction Department

New Jersey Bell Telephone Co.
540 Broad Street
Room 305
Newark, NJ 07101

Middlesex County Planning Board Middlesex County Administration Building John F. Kennedy Square 75 Bayard Street, 5th Floor New Brunswick, NJ 08901 Elizabethtown Gas Co. 1 Elizabeth Plaza P.O. Box 3175 Union, NJ 07083

Texas Eastern Transmission Corp. 501 Coolidge Street South Plainfield, NJ 07080

Buckeye Pipeline P.O. Box 368 Emaus, PA 18049 Middlesex Water Co. 1500 Ronson Road Iselin, NJ 08830

Parking Authority 120-B Liberty Street Metuchen, NJ 08840

INFORMATION OF FACT

MINOR SUBDIVISION OF 442 MAIN STREET
BLOCK 18 LOT 29.01

ZONE B-I CENTRAL BUSINESS DATE FEBRUARY I, 2023

MAP REFERENCES:
 BOUNDARY INFORMATION IS TAKEN FROM A MAP ENTITLED: "SUBDIVISION PLAN FOR MAIN STREET METUCHEN, LTD, BOROUGH OF METUCHEN, MIDDLESEX COUNTY, NEW JERSEY." PREPARED BY PAUL BERG ASSOCIATES, L.S. & P.P., DATED MARCH 9 2001.
 SITE FEATURES SHOWN ARE APPROXIMATE AND TAKEN FROM A MAP ENTITLED: "METUCHEN

SAVINGS BANK, BRANCH BANK RENOVATION, SITE LIGHTING PLAN AND LIGHT DETAILS, 442 MAIN STREET, METUCHEN, NEW JERSEY". PREPARED BY THE LONGO PARTNERSHIP, ARCHITECTS. DATED MAY 1, 2002.

2. THIS PARCEL MAY BE SUBJECT TO UNDERGROUND UTILITY EASEMENTS WHICH ARE NOT SHOWN.

3. OWNER: MANASQUAN BANK

732-632-8119

442 MAIN STREET, METUCHEN, NJ 08840
732-548-7400
4. APPLICANT: BOROUGH OF METUCHEN, JAY MULDOON, ADMINISTRATOR
500 MAIN STREET, METUCHEN, NJ 08840

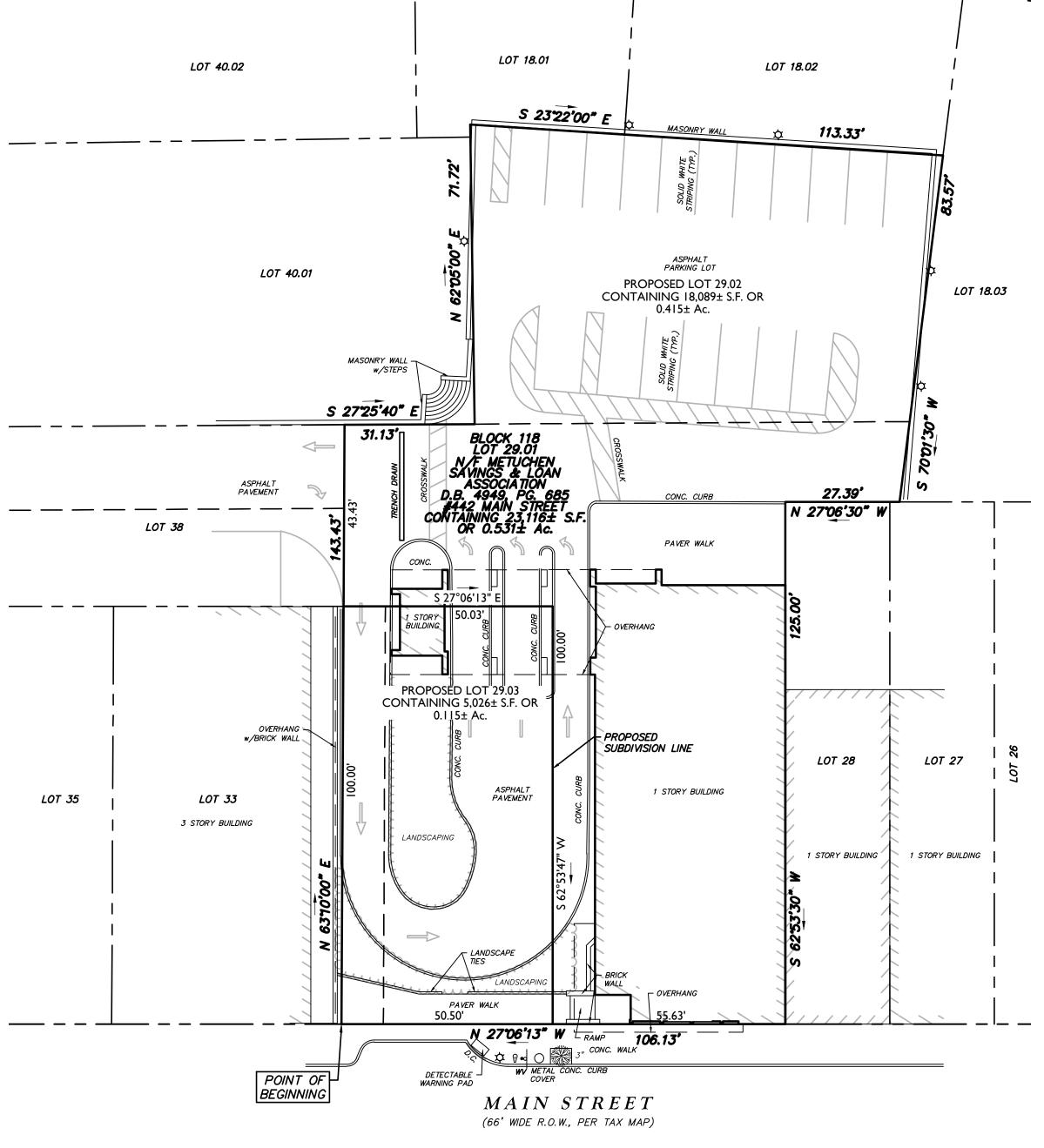
5. THIS SURVEY REPRESENTS CONDITIONS VISIBLE ON GOOGLE EARTH AND REFERENCES I a AND I b AND IS SUBJECT TO AN UPDATED SURVEY. THE UNDERSIGNED PROFESSIONAL IS NOT RESPONSIBLE FOR THE PRESENCE OF UNDERGROUND UTILITIES OR STRUCTURES IF SAME ARE NOT VISIBLE OR

6. IF THIS DOCUMENT DOES NOT CONTAIN A RAISED IMPRESSION SEAL OF THE PROFESSIONAL, IT IS NOT AN AUTHORIZED ORIGINAL AND MAY HAVE BEEN ALTERED.

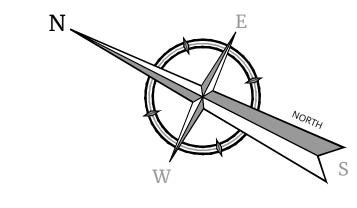
APPROVED BY THE PLANNING BOARD____

(PLANNING BOARD SECRETARY)

(CHAIRMAN) (DATE



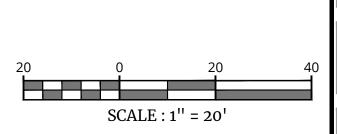
ZONING DISTRICTS	LOT AREA/DENSITY			LOT DIMENSIONS		SETBACKS						
						FRONT YARD (FEET)	(FEET)		REAR YARD (FEET)	COVERAGE		HEIGHT
	MINIMUM LOT AREA (SQURE FEET)	MINIMUM LOT AREA PER DEWELLING UNIT (SQUARE FEET)	MAXIMUM DENSITY (DWELLING UNITS PER ACRE)	MINIMUM LOT WIDTH (FEET)	MINIMUM LOT DEPTH (FEET)		EACH	вотн		MAXIMUM BUILDING (% OF LOT)	MAXIMUM IMPERVIOUS (% OF LOT)	MAXIMUM (FEET/STORY)
B-1 CENTERAL BUSINESS	4,000	N/A	N/A	40	100	10	0	0	10	70%	90%	35/3 MIN. 2
LOT 29.02	18,089	N/A	N/A	55.63	100	0	0	8.5'+/-	52'+/-	20%	75%	16'+/- 1
LOT 29.03	5,026	N/A	N/A	50.50	100	0	0	0	0	0	99%	0



200' OWNERS LIST

Block	Lot Qualifier	Location	Owner	Street	CityState	Zip
114	6	465-469 MAIN ST.	HONG, ALBERT	516 ROFF AVE UNIT	PALISADE PARK	
				B	NJ	
114	9.05	463 MAIN ST.	BERGER & ASSOCIATES I LLC	402 MAIN ST STE 204 217 WASHINGTON	METUCHEN, NJ	0884
114	11	457-459 MAIN ST	DAG HOLDINGS LLC	ST.	TOMS RIVERS, NJ	0875
114	13.05	445-455 MAIN ST	C G N ASSOCIATES	445-455 MAIN ST	METUCHEN, NJ	0884
114	15.05	445-435 MAIN ST	C G N ASSOCIATES	445-455 MAIN ST	METUCHEN, NJ	0884
114	16.05	445-455 MAIN ST	C G N ASSOCIATES	445-455 MAIN ST	METUCHEN, NJ	0884
114	17.05	439-443 MAIN ST.	MONGELLILLC	439-443 MAIN ST	METUCHEN, NJ	0884
114	21	431-437 MAIN ST.	LEE MGMT/ <u>M3</u> REALTY/MEL, EVANS	1910 OAK TREE ROAD	EDISON, NJ	0882
114	24					
114	25					
114	26					
114	61	431-437 MAIN ST,	LEE MGMT/M3 REALTY/MEL EVANS	1910 OAK TREE ROAD	EDISON, NJ	08820
114	65	431-437 MAIN ST.	LEB MGMT/ <u>M3</u> REALTY/MEL EVANS	1910 OAK TREE ROAD	EDISON, NJ	08820
114	68	64 PEARL ST	PARKING AUTHORITY OF METUCHEN	500 MAIN ST.	METUCHEN, NJ	08840
117	48	21 HIGHLAND AVE.	PANA, A DE LA PAZ& E-TRUSTEES & M	7 ASPEN CIR	EDISON, NJ	08820
117	50	HIGHLAND AVE.	HIGHLAND MAIN ACQUISITION LLC	1 HIGHLAND AVE.	METUCHEN, NJ	08840
117	52	13-15 HIGHLAND AVE.	MARS REALTY LLC	360 MAIN ST #442	METUCHEN, NJ	08840
117	54.01	470 MAIN ST.	HIGHI, AND MAIN ACQUISITION LLC	1 HIGHLAND AVE.	METLICHEN, NJ	08840
118	5	35 HILLSIDE AVE.	DIGIROLAMO, JODIE C	35 HILLSIDE AVE	METUCHEN, NJ	08840
118	7	33 HILLSIDE AVE.	THORNTON, MITSUKO I	33 HILLSIDE AVE	METUCHEN, NJ	08840
118	9	31 HILLSIDE AVE.	PIERCE, HELEN M	31 HILLSIDE AVE	METUCHEN, NJ	08840
	t Lot Qualitier		Owner	Street	CityState	Zip
118	11	29 HILLSIDE AVE.	LE, VUT	29 HILLSIDE AVE	METUCHEN, NJ	0884
118	12	52 INN PL.	DEL ROSARIO CESAR & CORAZON	55 ROBBINS PL	METUCHEN, NJ	0884
118	13.01	55 ROBINS PL.	DEL ROSARIO, CESAR & CORAZON	55 ROBINS PLACE.	METUCHEN, NI	0884
118	14.01	SO ACOUNTY P.E.	DEL NOMANO, CESAR & CORAZON	33 ROBINS FLACE.	METOCHEN, NJ	00046
118	14,02	55 ROBINS PL.	DEL ROSARIO, CESAR & CORAZON	55 ROBINS PLACE.	METUCHEN, NJ	0884
118	15	INN PL	CYDANALLC	20 HIGHLAND AVE	METUCHEN NJ	0884
118	16	INN PL	CYDANALLC	20 HIGHLAND AVE	METUCHEN NJ	0884
118	17	INN PL	CYDANALLC	20 HIGHLAND AVE	METUCHEN NJ	08540
118	18.04	INN PL	AITKEN, DAVID	24 HIGHLAND AVE	METUCHEN, NJ	08846
118	18.05	INN PL.	CYDANA LLC	20 HIGHLAND AVE	METUCHEN NJ	08840
118	19.01	25 HILLSIDE AVE.	HILLSIDE METUCHEN APARTMENTS LLC	3010 BORDENTOWN AVE	PARLIN, NJ	08859
118	22	424 MAIN ST.	MASTOROU, GEORGE & MARIA	424 MAIN ST	METUCHEN, NJ	08840
118	23	422 MAIN ST.	A J W ANDREW LLC	25 ROBINS PL	METUCHEN, NJ	08840
118	23.01	424 MAIN ST.	MASTOROU, GEORGE & MARIA	424 MAIN ST	METUCHEN, NJ	08840
118	24.01	426-428 MAIN ST.	GIOMAR PROPERTIES LLC	428 MAIN ST	METUCHEN, NJ	08840
118	26	430-438 MAIN ST.	430-438 MAIN STREET LLC	30 LUM AVENUE	CHATHAM, NJ	07928
118	27	430-438 MAIN ST.	430-438 MAIN STREET LLC	30 LUM AVENUE	CHATHAM, NJ	07928
118	28 29.01	430-438 MAIN ST. 442 MAIN STREET	430-438 MAIN STREET LLC METUCHEN SAVINGS & LOAN	30 LUM AVENUE 429 MAIN STREET	CHATHAM, NJ METUCHEN, NJ	07928
118	33.01	450-460 MAIN	ASSOCIATION MAIN STREET METUCHEN, LTD.	450 MAIN ST.	e Massaras e a casa e a casa e	08840
118	40.02	20 HIGHLAND	CYDANA LLC	20 HIGHLAND AVE	METUCHEN, NJ	
		AVE.				
118	40.03	HIGHLAND AVE. 20 HIGHLAND	MAIN STREET METUCHEN, LTD.	450 MAIN ST.	METUCHEN, NJ	
118		AVE. 24 HIGHLAND	CYDANALLC	20 HIGHLAND AVE	METUCHEN, NJ	
118	46	AVE. 32 HIGHLAND	ATTKEN, DAVID	24 HIGHLAND AVE	METUCHEN, NJ	
118	48	AVE.	PETERSEN, GEOFFREY & MIWA	32 HIGHLAND AVE	METUCHEN, NJ	08840
118	62	59 ROBINS PL.	CRAFT, CHERYL	59 ROBINS PLACE	METUCHEN, NJ	08840
118	64	55 ROBINS PL.	DEL ROSARIO, CESAR & CORAZON	55 ROBINS PLACE.	and the second second second second	08840
18	66.01	55 ROBINS PL.	DEL ROSARIO, CESAR & CORAZON	55 ROBINS PLACE.	METUCHEN, NJ	08840
118	67	36 HIGHLAND AVE.	GRANT, EVELYN S & MCKIERNAN, THOMAS F	36 HIGHLAND AVE	METUCHEN NJ	08840

118 68 65 ROBINS PL. MOORE, MAE FRANCES



65 ROBINS PLACE METUCHEN, N.J. 08840

Colliers

Engineering & Design

www.colliersengineering.com

opyright © 2023. Colliers Engineering & Design All Rights Reserved. This drawin

Copyright © 2023. Colliers Engineering & Design All Rights Reserved. This drawin and all the information contained herein is authorized for use only by the party f whom the services were contracted or to whom it is certified. This drawing may n be copied, reused, disclosed, distributed or relied upon for any other purpo without the express written consent of Colliers Engineering & Design.


Doing Business as



Call before you dig.

FOR STATE SPECIFIC DIRECT PHONE NUMBERS

VISIT: WWW.CALL811.COM



MINOR SUBDIVISION PLAN

FOR
BOROUGH OF
METUCHEN

BLOCK 118 LOT 29.01

BOROUGH OF METUCHEN MIDDLESEX COUNTY NEW JERSEY

Colliers

HOLMDEL (Headquarters)

101 Crawfords Corner Road,
Suite 3400
Holmdel, NJ 07733
Phone: 732.383.1950
COLLIERS ENGINEERING & DESIGN, INC.
DOING BUSINESS AS MASER CONSULTING

CALE: DATE: DRAWN BY: CHECKED BY:
AS SHOWN 2/23/23 M.H.S. T.J.C.

ROJECT NUMBER: DRAWING NAME:
MET0382 V-SUBD

SUBDIVISION PLAN

SHEET NUMBER:

Linear unit of measure: US Survey Foot (1 ft = 1200/3937 m)

NOTE: DO NOT SCALE DRAWINGS FOR CONSTRUCTION.